



Part II

**Regulations under the Regulations Act** 



Volume 43, No. 22 October 25, 2019 Halifax, Nova Scotia Printed by the Queen's Printer

Contents		
Act Reg.	No.	Page
Judicature Act		
Value of Chattels Exempt from Seizure Regulations-replacement 162/2	2019	500
Petroleum Products Pricing Act		
Prescribed Petroleum Products Prices	2019	501
Prescribed Petroleum Products Prices	2019	503
Special Places Protection Act		
Hectanooga Cedar Swamp Nature Reserve Designation	2019	496
Lake Annis Nature Reserve Designation 157/2	2019	490
River Denys Nature Reserve Designation		494
River Inhabitants Nature Reserve Designation of Additional Lands	2019	488
Wilderness Areas Protection Act		
Cape Mabou Wilderness Area Designation 161/2	2019	498
Tusket River Wilderness Area Designation of Additional Lands	2019	492

**In force date of regulations:** As of March 4, 2005\*, the date a regulation comes into force is determined by subsection 3(6) of the *Regulations Act*. The date a regulation is made, the date a regulation is approved, the date a regulation is filed and any date specified in a regulation are important to determine when the regulation is in force.

\*Date that subsections 3(6) and (7) and Sections 11 and 13 of the *Regulations Act* and amendments to the *Regulations Act* made by Chapter 46 of the Acts of 2004 were proclaimed in force.

#### N.S. Reg. 156/2019

## N.S. Reg. 156/2019

Made: October 2, 2019
Approved: September 30, 2019
Filed: October 2, 2019
River Inhabitants Nature Reserve Designation of Additional Lands

Order in Council 2019-269 dated September 30, 2019 Designation made by the Minister of Environment and approved by the Governor in Council pursuant to Section 14 of the *Special Places Protection Act* 

The Governor in Council on the report and recommendation of the Minister of Environment and the Minister of Lands and Forestry dated September 24, 2019, and pursuant to Section 14 of Chapter 438 of the Revised Statutes of Nova Scotia, 1989, the *Special Places Protection Act*, is pleased to approve<del>d</del> the designation of lands by the Minister of Environment as an addition to the River Inhabitants Nature Reserve ecological site designation, N.S. Reg. 139/2006, made by the Minister of Environment and Labour and approved by the Governor in Council by Order in Council 2006-351 dated July 24, 2006, in the form set forth in Schedule "A" attached to and forming part of the report and recommendation, effective on and after September 30, 2019.

Schedule "A"

In the matter of Section 14 of Chapter 438 of the Revised Statutes of Nova Scotia, 1989, the Special Places Protection Act

- and -

## In the matter of the designation of land near Port Hawkesbury, Inverness County as an addition to River Inhabitants Nature Reserve

I, Gordon Wilson, Minister of Environment for the Province of Nova Scotia, pursuant to Section 14 of Chapter 438 of the Revised Statutes of Nova Scotia, 1989, the *Special Places Protection Act*, hereby designate the area of land described in Appendix A and shown on the map attached as Appendix B as an addition to the River Inhabitants Nature Reserve ecological site designation, N.S. Reg. 139/2006, made by the Minister of Environment and Labour and approved by the Governor in Council by Order in Council 2006-351 dated July 24, 2006.

Pursuant to subsection 14(3) of the Act, this designation is effective on and after the date it is published in the *Royal Gazette*.

The written consent to the designation of these lands has been granted by the owner, Georgia-Pacific Canada Inc., and filed with the Department of Environment.

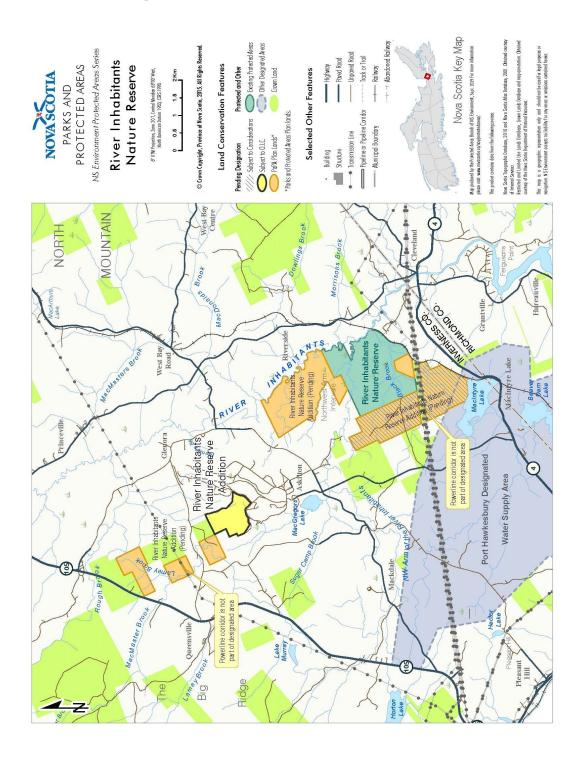
In accordance with subsection 14(6) of the Act, this designation will be registered in the registry of deeds office for the registration district in which the lands are situated.

Dated and made at Halifax Regional Municipality, Province of Nova Scotia, October 2, 2019.

## Appendix A Description of Addition to River Inhabitants Nature Reserve Ecological Site (original designation approved by Order in Council 2006-351)

ALL and singular that certain lot, piece or parcel of land located in the County of Inverness, Province of Nova Scotia, shown outlined in bold as Parcel A on Field Plot P-003/10, filed at the Surveys Division of the Department of Lands and Forestry, Halifax, Nova Scotia, and containing an area of 91 hectares more or less.

Appendix B Map of Addition to River Inhabitants Nature Reserve



# N.S. Reg. 157/2019

Made: October 2, 2019 Approved: September 30, 2019 Filed: October 2, 2019 Lake Annis Nature Reserve Designation

> Order in Council 2019-270 dated September 30, 2019 Designation made by the Minister of Environment and approved by the Governor in Council pursuant to Section 14 of the *Special Places Protection Act*

The Governor in Council on the report and recommendation of the Minister of Environment and the Minister of Lands and Forestry dated September 24, 2019, and pursuant to Section 14 of Chapter 438 of the Revised Statutes of Nova Scotia, 1989, the *Special Places Protection Act*, is pleased to approve the designation by the Minister of Environment of an ecological site to be known as Lake Annis Nature Reserve, in the form set forth in Schedule "A" attached to and forming part of the report and recommendation, effective on and after September 30, 2019.

Schedule "A"

In the matter of Section 14 of Chapter 438 of the Revised Statutes of Nova Scotia, 1989, the Special Places Protection Act

- and -

## In the matter of the designation of an ecological site near Lake Annis, Yarmouth County to be known as Lake Annis Nature Reserve

I, Gordon Wilson, Minister of Environment for the Province of Nova Scotia, pursuant to Section 14 of Chapter 438 of the Revised Statutes of Nova Scotia, 1989, the *Special Places Protection Act*, hereby designate the area of land described in Appendix A and shown on the map attached as Appendix B to be known as Lake Annis Nature Reserve.

Pursuant to subsection 14(3) of the Act, this designation is effective on and after the date it is published in the *Royal Gazette*.

The written consent to the designation of these lands has been granted by the owner, Douglas M. Moore, and filed with the Department of Environment.

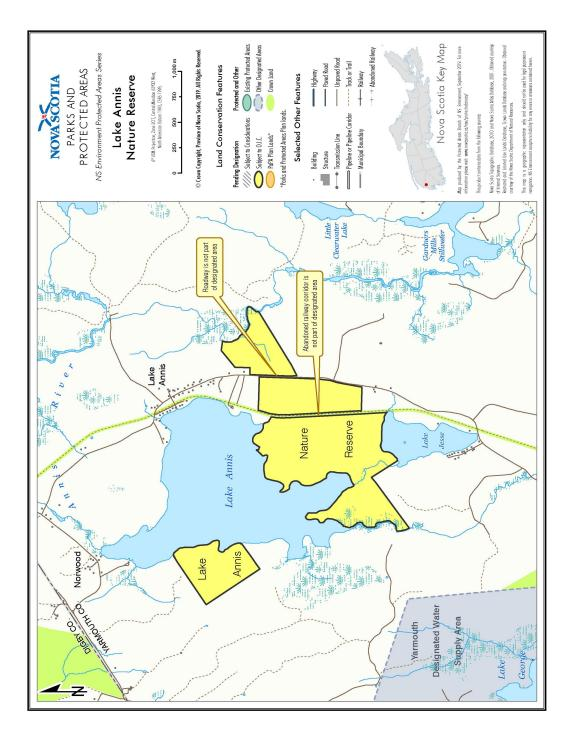
In accordance with subsection 14(6) of the Act, this designation will be registered in the registry of deeds office for the registration district in which the lands are situated.

Dated and made at Halifax Regional Municipality, Province of Nova Scotia, October 2, 2019.

### Appendix A Description of Lake Annis Nature Reserve

ALL and singular that certain lot, piece or parcel of land located in the County of Yarmouth, Province of Nova Scotia, shown outlined in bold as Lake Annis Nature Reserve on Field Plot P-031/19, filed at the Surveys Division of the Department of Lands and Forestry, Halifax, Nova Scotia, and containing an area of 189 hectares more or less.

Appendix B Map of Lake Annis Nature Reserve



#### N.S. Reg. 158/2019

## N.S. Reg. 158/2019

Made: October 2, 2019 Approved: September 30, 2019 Filed: October 2, 2019 Tusket River Wilderness Area Designation of Additional Lands

> Order in Council 2019-271 dated September 30, 2019 Designation made by the Minister of Environment and approved by the Governor in Council pursuant to Section 11 of the *Wilderness Areas Protection Act*

The Governor in Council on the report and recommendation of the Minister of Environment and the Minister of Lands and Forestry dated September 24, 2019, and pursuant to Section 11 of Chapter 27 of the Acts of 1998, the *Wilderness Areas Protection Act*, is pleased to approve the designation of lands by the Minister of Environment as an addition to the Tusket River Wilderness Area, N.S. Reg. 259/2015, made by the Minister of Environment and approved by the Governor in Council by Order in Council 2015-201 dated June 16, 2015, in the form set forth in Schedule "A" attached to and forming part of the report and recommendation, effective on and after September 30, 2019.

Schedule "A"

### In the matter of Section 11 of Chapter 27 of the Acts of 1998, the Wilderness Areas Protection Act

- and -

## In the matter of the designation of lands to be added to Tusket River Wilderness Area

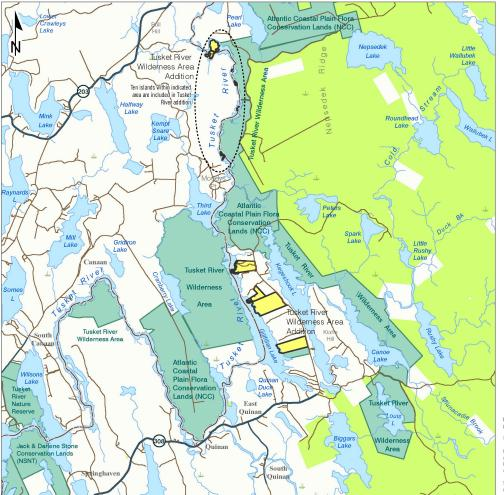
I, Gordon Wilson, Minister of Environment for the Province of Nova Scotia, pursuant to clause 11(3)(b) of Chapter 27 of the Acts of 1998, the *Wilderness Areas Protection Act*, hereby designate an area of Crown land in Yarmouth County, with approximate boundaries as shown on the map attached as Appendix A, as an addition to Tusket River Wilderness Area designation, N.S. Reg. 259/2015, made by the Minister of Environment and approved by the Governor in Council by Order in Council 2015-201 dated June 16, 2015.


The actual boundaries of the designated additional areas shall be as described and shown on a description and plan signed by the Director of Surveys and deposited in the Provincial Crown Land Information Management Centre, formerly known as the Provincial Crown Land Records Centre, as required by subsection 11(3) of the Act, the signed description and plan forming part of this designation.

This designation is effective on and after the later of the date it is approved by the Governor in Council and the date the description and plan are deposited in the Provincial Crown Land Information Management Centre.

Dated and made at Halifax Regional Municipality, Province of Nova Scotia, October 2, 2019.

## Appendix A Map Showing Approximate Boundaries of Addition to Tusket River Wilderness Area





This product contains data from the following sources:

Nava Scela Copographic Database, 2010 and Nava Scela Miss Database, 2001. Obtained countery of Internal Services. Restricted and Umined Use Lands Database, Green Lands Database and map annotation. Obtained countery of the Nava Scela Department of Natural Resources.

This map is a geographic representation only and should not be used for legal purposes or navigation. NS Environment accepts no liability for any errors or omissions contained herein.

# N.S. Reg. 159/2019

Made: October 2, 2019 Approved: September 30, 2019 Filed: October 2, 2019 River Denys Nature Reserve Designation

> Order in Council 2019-272 dated September 30, 2019 Designation made by the Minister of Environment and approved by the Governor in Council pursuant to Section 14 of the *Special Places Protection Act*

The Governor in Council on the report and recommendation of the Minister of Environment and the Minister of Lands and Forestry dated September 24, 2019, and pursuant to Section 14 of Chapter 438 of the Revised Statues [Statutes] of Nova Scotia, 1989, the *Special Places Protection Act*, is pleased to approve the designation by the Minister of Environment of an ecological site to be known as River Denys Nature Reserve, in the form set forth in Schedule "A" attached to and forming part of the report and recommendation, effective on and after September 30, 2019.

Schedule "A"

In the matter of Section 14 of Chapter 438 of the Revised Statutes of Nova Scotia, 1989, the Special Places Protection Act

- and -

## In the matter of the designation of an ecological site along River Denys, Inverness County to be known as River Denys Nature Reserve

I, Gordon Wilson, Minister of Environment for the Province of Nova Scotia, pursuant to Section 14 of Chapter 438 of the Revised Statutes of Nova Scotia, 1989, the *Special Places Protection Act*, hereby designate the area of land described in Appendix A and shown on the map attached as Appendix B to be known as River Denys Nature Reserve.

Pursuant to subsection 14(3) of the Act, this designation is effective on and after the date it is published in the *Royal Gazette*.

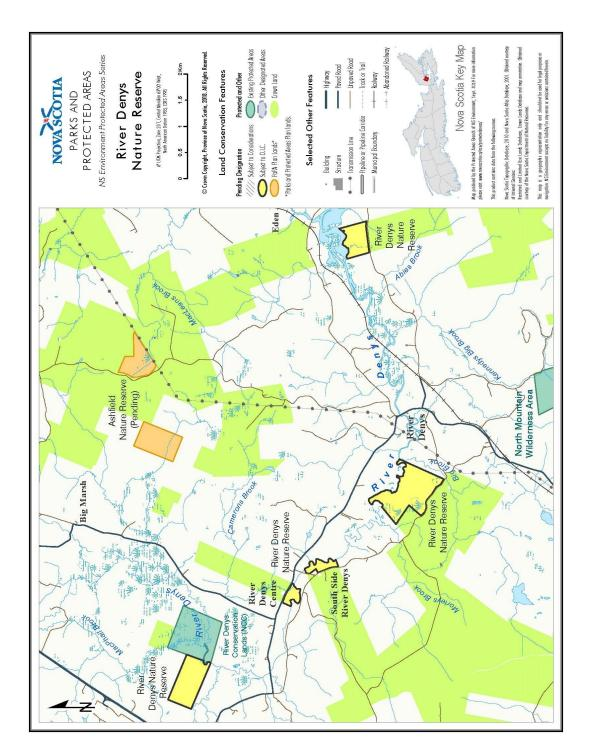
In accordance with subsection 14(6) of the Act, this description will be registered in the registry of deeds office for the registration district in which the lands are situated.

Dated and made at Halifax Regional Municipality, Province of Nova Scotia, October 2, 2019.

## Appendix A Description of River Denys Nature Reserve

ALL and singular that certain lot, piece or parcel of land located in the County of Inverness, Province of Nova Scotia, shown outlined in bold as Crown Land on Field Plot P-039/19, filed at the Surveys Division of the Department of Lands and Forestry, Halifax, Nova Scotia, and containing a total area of 161 hectares more or less.

Appendix B Map of River Denys Nature Reserve



## N.S. Reg. 160/2019

Made: October 2, 2019 Approved: September 30, 2019 Filed: October 2, 2019 Hectanooga Cedar Swamp Nature Reserve Designation

> Order in Council 2019-273 dated September 30, 2019 Designation made by the Minister of Environment and approved by the Governor in Council pursuant to Section 14 of the *Special Places Protection Act*

The Governor in Council on the report and recommendation of the Minister of Environment and the Minister of Lands and Forestry dated September 24, 2019, and pursuant to Section 14 of Chapter 438 of the Revised Statutes of Nova Scotia, 1989, the *Special Places Protection Act*, is pleased to approve the designation by the Minister of Environment of [an] ecological site to be known as Hectanooga Cedar Swamp Nature Reserve, in the form set forth in Schedule "A" attached to and forming part of the report and recommendation, effective on and after September 30, 2019.

Schedule "A"

In the matter of Section 14 of Chapter 438 of the Revised Statutes of Nova Scotia, 1989, the Special Places Protection Act

- and -

## In the matter of the designation of an ecological site near Hectanooga, Digby County to be known as Hectanooga Cedar Swamp Nature Reserve

I, Gordon Wilson, Minister of Environment for the Province of Nova Scotia, pursuant to Section 14 of Chapter 438 of the Revised Statutes of Nova Scotia, 1989, the *Special Places Protection Act*, hereby designate the area of land described in Appendix A and shown on the map attached as Appendix B to be known as Hectanooga Cedar Swamp Nature Reserve.

Pursuant to subsection 14(3) of the Act, this designation is effective on and after the date it is published in the *Royal Gazette*.

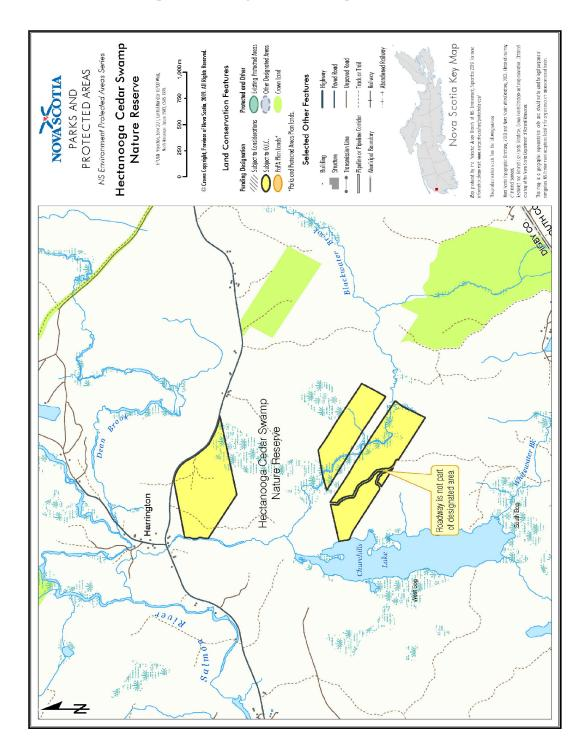
In accordance with subsection 14(6) of the Act, this description will be registered in the registry of deeds office for the registration district in which the lands are situated.

Dated and made at Halifax Regional Municipality, Province of Nova Scotia, October 2, 2019.

## Appendix A Description of Hectanooga Cedar Swamp Nature Reserve

ALL and singular that certain lot, piece or parcel of land located in the County of Digby, Province of Nova Scotia, shown outlined in bold as Crown Land on Field Plot P-040/19, filed at the Surveys Division of the Department of Lands and Forestry, Halifax, Nova Scotia, and containing a total area of 108 hectares more or less.

Appendix B Map of Hectanooga Cedar Swamp Nature Reserve



# N.S. Reg. 161/2019

Made: October 2, 2019 Approved: September 30, 2019 Filed: October 2, 2019 Cape Mabou Wilderness Area Designation

> Order in Council 2019-274 dated September 30, 2019 Designation made by the Minister of Environment and approved by the Governor in Council pursuant to Section 11 of the *Wilderness Areas Protection Act*

The Governor in Council on the report and recommendation of the Minister of Environment and the Minister of Lands and Forestry dated September 24, 2019, and pursuant to Section 11 of Chapter 27 of the Acts of 1998, the *Wilderness Areas Protection Act*, is pleased to approve the designation by the Minister of Environment of a wilderness area to be known as Cape Mabou Wilderness Area, in the form set forth in Schedule "A" attached to and forming part of the report and recommendation, effective on and after September 30, 2019.

Schedule "A"

In the matter of Section 11 of Chapter 27 of the Acts of 1998, the Wilderness Areas Protection Act

- and -

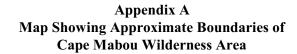
## In the matter of the designation of an area of Crown land in Inverness County to be known as Cape Mabou Wilderness Area

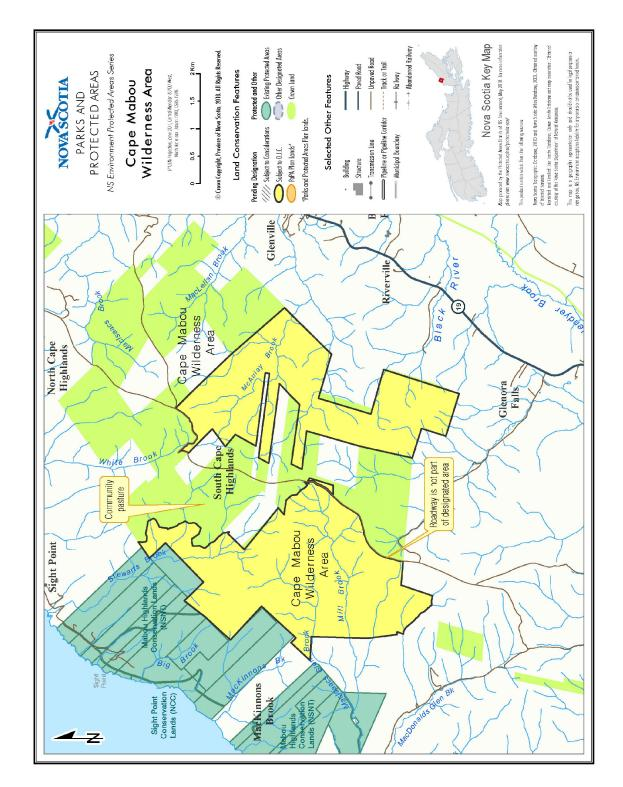
I, Gordon Wilson, Minister of Environment for the Province of Nova Scotia, pursuant to clause 11(3)(a) of Chapter 27 of the Acts of 1998, the *Wilderness Areas Protection Act*, hereby designate an area of Crown land in Inverness County, with approximate boundaries as shown on the map attached as Appendix A, as a wilderness area to be known as Cape Mabou Wilderness Area.

The actual boundaries of Cape Mabou Wilderness Area shall be as described and shown on a description and plan signed by the Director of Surveys and deposited in the Provincial Crown Land Information Management Centre, formerly known as the Provincial Crown Land Records Centre, as required by subsection 11(3) of the Act, the signed description and plan forming part of this designation.

This designation is effective on and after the later of the date it is approved by the Governor in Council and the date the description and plan are deposited in the Provincial Crown Land Information Management Centre.

Dated and made at Halifax Regional Municipality, Province of Nova Scotia, October 2, 2019.





#### N.S. Reg. 162/2019

## N.S. Reg. 162/2019

Made: October 1, 2019 Filed: October 2, 2019 Value of Chattels Exempt from Seizure Regulations-replacement

> Order in Council 2019-278 dated October 1, 2019 Repeal of regulations and regulations made by the Governor in Council pursuant to Section 45 of the *Judicature Act*

The Governor in Council on the report and recommendation of the Attorney General and Minister of Justice dated August 14, 2019, and pursuant to Section 45 of Chapter 240 of the Revised Statutes of Nova Scotia, 1989, the *Judicature Act*, is pleased, effective on and after October 1, 2019, to

- (a) repeal the *Value of Chattels Exempt from Seizure Regulations*, N.S. Reg. 112/1985, made by the Governor in Council by Order in Council 85-715 dated July 2, 1985; and
- (b) make new regulations respecting the value of chattels exempt from seizure in the form set forth in Schedule "A" attached to and forming part of the report and recommendation.

#### Schedule "A"

### Regulations Respecting the Value of Chattels Exempt from Seizure made by the Governor in Council under Section 45 of Chapter 240 of the Revised Statutes of Nova Scotia, 1989, the *Judicature Act*

### Citation

1 These regulations may be cited as the *Value of Chattels Exempt from Seizure Regulations*.

### Chattels used in debtor's chief occupation

2 The aggregate value of chattels used in the debtor's chief occupation that are exempt from seizure under clause 45(1)(e) of the *Judicature Act* is \$7500.

#### Motor vehicle

3 The aggregate value of the motor vehicle that is exempt from seizure under clause 45(1)(f) of the *Judicature Act* is \$6500.

## N.S. Reg. 163/2019

Made: October 3, 2019 Filed: October 4, 2019 Prescribed Petroleum Products Prices

> Order dated October 3, 2019 made by the Nova Scotia Utility and Review Board pursuant to Section 14 of the *Petroleum Products Pricing Act* and Sections 16 to 19 of the *Petroleum Products Pricing Regulations*

Order

#### In the matter of the *Petroleum Products Pricing Act*

M09428

- and -

### In the matter of prescribing prices for petroleum products pursuant to Section 14 of the *Petroleum Products Pricing Act* and Sections 16 to 19 of the *Petroleum Products Pricing Regulations*

Before: Steven Murphy, MBA, P.Eng., Member

**Whereas** the purpose of the *Petroleum Products Pricing Regulations* is to ensure just and reasonable prices for specified petroleum products taking into consideration the objectives of preserving the availability of such products in rural areas, stabilizing prices of such products and minimizing the variances in prices of such products across the Province;

And whereas the Nova Scotia Utility and Review Board ("Board") considered the manner in which it would proceed to set petroleum product prices in its decision, 2006 NSUARB 108, issued on October 16, 2006;

And whereas the Board revised the wholesale margin effective January 4, 2013, in its decision, 2012 NSUARB 213, issued on December 12, 2012;

And whereas the Board revised the retail margin and the transportation allowance effective October 28, 2016, in its decision, 2016 NSUARB 168, issued on September 26, 2016;

And whereas the average of the average of the daily high and low reported product prices (in Canadian cents) for the period ended October 2, 2019, are:

Grade 1 Regular gasoline	59.32¢ per litre
Ultra-low-sulfur diesel oil	67.10¢ per litre

Now therefore the Board prescribes the benchmark prices for petroleum products to be:

Gasoline:	
Grade 1	59.32¢ per litre
Grade 2	62.32¢ per litre
Grade 3	65.32¢ per litre
Ultra-low-sulfur diesel oil	67.10¢ per litre

And now therefore the Board has determined, based on historical data regarding price changes and to achieve revenue neutrality, it is appropriate to apply, and the Board so orders, forward averaging corrections of:

Gasoline:	minus 0.40¢ per litre
Ultra-low-sulfur diesel oil:	plus 0.00¢ per litre

And whereas a winter blending adjustment of plus 1.07¢ per litre is required for ultra-low-sulfur diesel oil;

And now therefore the Board prescribes the prices for petroleum products as set forth in Schedule "A" effective on and after 12:01 a.m., October 4, 2019.

Dated at Halifax, Nova Scotia, this 3rd day of October, 2019.

sgd. *Lisa Wallace* Clerk of the Board

## Schedule "A"

## Prices Prescribed for Petroleum Products under the *Petroleum Products Pricing Act* and the *Petroleum Products Pricing Regulations* effective on and after 12:01 a.m. on October 4, 2019

Nova Scotia Petroleum Price Schedule								
Petroleum Prices in Cents/Litre				Self-Service Full-Servi		Service		
					Pump	Prices	Pump	Prices
					(Pump	Prices inc	clude <del>s</del> 15	% HST)
	Base	Fed.	Prov.	Wholesale				
	Wholesale	Excise	Tax	Selling	Min	Max	Min	Max
	Price	Tax	Тuл	Price				
Zone 1								
Regular Unleaded	67.11	10.0	15.5	92.61	112.4	114.6	112.4	999.9
Mid-Grade Unleaded	70.11	10.0	15.5	95.61	115.8	118.0	115.8	999.9
Premium Unleaded	73.11	10.0	15.5	98.61	119.3	121.5	119.3	999.9
Ultra-Low-Sulfur Diesel	76.62	4.0	15.4	96.02	116.3	118.5	116.3	999.9
Zone 2								
Regular Unleaded	67.61	10.0	15.5	93.11	112.9	115.1	112.9	999.9
Mid-Grade Unleaded	70.61	10.0	15.5	96.11	116.4	118.6	116.4	999.9
Premium Unleaded	73.61	10.0	15.5	99.11	119.8	122.0	119.8	999.9
Ultra-Low-Sulfur Diesel	77.12	4.0	15.4	96.52	116.9	119.0	116.9	999.9
Zone 3								
Regular Unleaded	68.01	10.0	15.5	93.51	113.4	115.6	113.4	999.9
Mid-Grade Unleaded	71.01	10.0	15.5	96.51	116.9	119.0	116.9	999.9
Premium Unleaded	74.01	10.0	15.5	99.51	120.3	122.5	120.3	999.9
Ultra-Low-Sulfur Diesel	77.52	4.0	15.4	96.92	117.3	119.5	117.3	999.9
Zone 4								
Regular Unleaded	68.11	10.0	15.5	93.61	113.5	115.7	113.5	999.9
Mid-Grade Unleaded	71.11	10.0	15.5	96.61	117.0	119.2	117.0	999.9
Premium Unleaded	74.11	10.0	15.5	99.61	120.4	122.6	120.4	999.9
Ultra-Low-Sulfur Diesel	77.62	4.0	15.4	97.02	117.4	119.6	117.4	999.9
Zone 5								
Regular Unleaded	68.11	10.0	15.5	93.61	113.5	115.7	113.5	999.9
Mid-Grade Unleaded	71.11	10.0	15.5	96.61	117.0	119.2	117.0	999.9
Premium Unleaded	74.11	10.0	15.5	99.61	120.4	122.6	120.4	999.9
Ultra-Low-Sulfur Diesel	77.62	4.0	15.4	97.02	117.4	119.6	117.4	999.9
Zone 6								
Regular Unleaded	68.81	10.0	15.5	94.31	114.3	116.5	114.3	999.9
Mid-Grade Unleaded	71.81	10.0	15.5	97.31	117.8	120.0	117.8	999.9
Premium Unleaded	74.81	10.0	15.5	100.31	121.2	123.4	121.2	999.9
Ultra-Low-Sulfur Diesel	78.32	4.0	15.4	97.72	118.2	120.4	118.2	999.9

## N.S. Reg. 164/2019

Made: October 10, 2019 Filed: October 11, 2019 Prescribed Petroleum Products Prices

> Order dated October 10, 2019 made by the Nova Scotia Utility and Review Board pursuant to Section 14 of the *Petroleum Products Pricing Act* and Sections 16 to 19 of the *Petroleum Products Pricing Regulations*

Order

#### In the matter of the Petroleum Products Pricing Act

M09439

- and -

## In the matter of prescribing prices for petroleum products pursuant to Section 14 of the *Petroleum Products Pricing Act* and Sections 16 to 19 of the *Petroleum Products Pricing Regulations*

Before: Stephen McGrath, LL.B., Member

**Whereas** the purpose of the *Petroleum Products Pricing Regulations* is to ensure just and reasonable prices for specified petroleum products taking into consideration the objectives of preserving the availability of such products in rural areas, stabilizing prices of such products and minimizing the variances in prices of such products across the Province;

And whereas the Nova Scotia Utility and Review Board ("Board") considered the manner in which it would proceed to set petroleum product prices in its decision, 2006 NSUARB 108, issued on October 16, 2006;

And whereas the Board revised the wholesale margin effective January 4, 2013, in its decision, 2012 NSUARB 213, issued on December 12, 2012;

And whereas the Board revised the retail margin and the transportation allowance effective October 28, 2016, in its decision, 2016 NSUARB 168, issued on September 26, 2016;

And whereas the average of the average of the daily high and low reported product prices (in Canadian cents) for the period ended October 9, 2019, are:

Grade 1 Regular gasoline	58.56¢ per litre
Ultra-low-sulfur diesel oil	67.14¢ per litre

Now therefore the Board prescribes the benchmark prices for petroleum products to be:

Gasoline:	
Grade 1	58.56¢ per litre
Grade 2	61.56¢ per litre
Grade 3	64.56¢ per litre
Ultra-low-sulfur diesel oil	67.14¢ per litre

And now therefore the Board has determined, based on historical data regarding price changes and to achieve revenue neutrality, it is appropriate to apply, and the Board so orders, forward averaging corrections of:

Gasoline:	minus 0.4¢ per litre
Ultra-low-sulfur diesel oil:	nil

And whereas a winter blending adjustment of plus 1.97¢ per litre is required for ultra-low-sulfur diesel oil;

And now therefore the Board prescribes the prices for petroleum products as set forth in Schedule "A" effective on and after 12:01 a.m., October 11, 2019.

Dated at Halifax, Nova Scotia, this 10th day of October, 2019.

sgd: *Doreen Friis* Clerk of the Board

## Schedule "A"

## Prices Prescribed for Petroleum Products under the *Petroleum Products Pricing Act* and the *Petroleum Products Pricing Regulations* effective on and after 12:01 a.m. on October 11, 2019

Nova Scotia Petroleum Price Schedule								
Petroleum Prices in Cents/Litre				Self-S	Self-Service Full-Ser		Service	
					Pump	Prices	Pump	Prices
					(Pump ]	Prices inc	clude <del>s</del> 15	% HST)
	Base	Fed.	Prov.	Wholesale				
	Wholesale	Excise	Tax	Selling	Min	Max	Min	Max
	Price	Tax	1 dA	Price				
Zone 1								
Regular Unleaded	66.35	10.0	15.5	91.85	111.5	113.7	111.5	999.9
Mid-Grade Unleaded	69.35	10.0	15.5	94.85	114.9	117.1	114.9	999.9
Premium Unleaded	72.35	10.0	15.5	97.85	118.4	120.6	118.4	999.9
Ultra-Low-Sulfur Diesel	77.56	4.0	15.4	96.96	117.4	119.6	117.4	999.9
Zone 2								
Regular Unleaded	66.85	10.0	15.5	92.35	112.1	114.3	112.1	999.9
Mid-Grade Unleaded	69.85	10.0	15.5	95.35	115.5	117.7	115.5	999.9
Premium Unleaded	72.85	10.0	15.5	98.35	119.0	121.2	119.0	999.9
Ultra-Low-Sulfur Diesel	78.06	4.0	15.4	97.46	117.9	120.1	117.9	999.9
Zone 3								
Regular Unleaded	67.25	10.0	15.5	92.75	112.5	114.7	112.5	999.9
Mid-Grade Unleaded	70.25	10.0	15.5	95.75	116.0	118.2	116.0	999.9
Premium Unleaded	73.25	10.0	15.5	98.75	119.4	121.6	119.4	999.9
Ultra-Low-Sulfur Diesel	78.46	4.0	15.4	97.86	118.4	120.6	118.4	999.9
Zone 4								
Regular Unleaded	67.35	10.0	15.5	92.85	112.6	114.8	112.6	999.9
Mid-Grade Unleaded	70.35	10.0	15.5	95.85	116.1	118.3	116.1	999.9
Premium Unleaded	73.35	10.0	15.5	98.85	119.5	121.7	119.5	999.9
Ultra-Low-Sulfur Diesel	78.56	4.0	15.4	97.96	118.5	120.7	118.5	999.9
Zone 5								
Regular Unleaded	67.35	10.0	15.5	92.85	112.6	114.8	112.6	999.9
Mid-Grade Unleaded	70.35	10.0	15.5	95.85	116.1	118.3	116.1	999.9
Premium Unleaded	73.35	10.0	15.5	98.85	119.5	121.7	119.5	999.9
Ultra-Low-Sulfur Diesel	78.56	4.0	15.4	97.96	118.5	120.7	118.5	999.9
Zone 6								
Regular Unleaded	68.05	10.0	15.5	93.55	113.4	115.6	113.4	999.9
Mid-Grade Unleaded	71.05	10.0	15.5	96.55	116.9	119.1	116.9	999.9
Premium Unleaded	74.05	10.0	15.5	99.55	120.3	122.5	120.3	999.9
Ultra-Low-Sulfur Diesel	79.26	4.0	15.4	98.66	119.3	121.5	119.3	999.9